

Lecture 3- Introducing methodology and DSS for Urban Heavy rainfall IBFW including hazard and impact modeling(case of Mumbai):

Exercise on Hazard(including met event), Impact, Vulnerability and Exposure (the map exercise) and prearation of Risk matrix for prearation of IBFW)

IMD FUNCTIONAL GROUP-SPECIAL INPUT FROM RMC MUMBAI-Miss Nitha. T.S

UNDER THE GUIDANCE OF DR M. MOHAPATRA, DGM IMD

Presentation- DR RAJENDRA KUMAR JENAMANI

jenamanirk@gmail.com

National Weather Forecasting Center(NWFC)

IMD, New Delhi

Workshop on Impact-based Forecast and Warning Services (IBFWS)-1st WMO-PTC/GCC Workshop by Panel on Tropical Cyclones and Gulf Countries Council at Muscat





Objective

- > Collection of HIVE Data for Mumbai and computation of Risk and impact matrix
- ✓ Data sources and types
- ✓ Excel sheet of all historical data -rain and impact data for exercises
- > Preparation Impact matrix-use different data file of Excel sheet
- Monitoring System
- City rainfall network and flood gauges for depth -High density observational urban network
- RADAR
- > Event -rainfall forecast from Urban high resolution NWP products
- Flood models- I-FLOWS, FFGS
- Hazard with Impact models
- > SOP and Real time IBFW-4 stages IBFW(examples from case of heavy rainfall in 2020-2023)
- Issue, Challenges and Suggestions

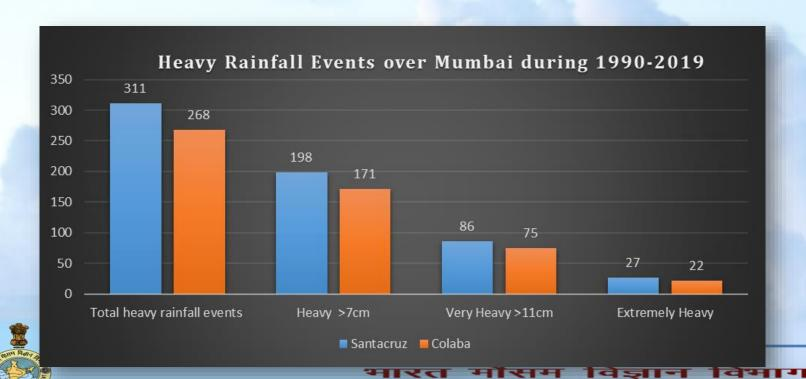


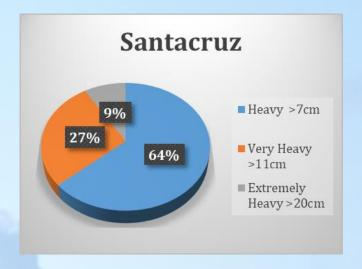


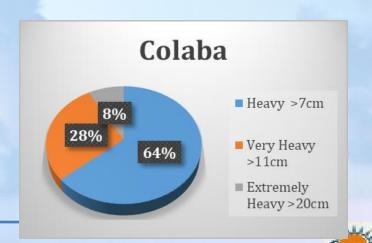
Analysis of Historical rainfall event data, Exposure, Impact and hazard analysis (vulnerability part)-preparation of Risk and response matrix-Mumbai IBFW-Heavy rainfall Modules –refer EXCLE SHEETS

INDIA METEOROLOGICAL DEPARTMENT

- ➤ Rainfall Data of Mumbai (June Sept) from past 30 years (1990 -2019) to assess the high impact events.
- > Data of Colaba & Santacruz stations were considered







Correlating the Rainfall data & Disaster data: Threshold Calculation

Flood Dates

Cumulative approach as well as individual heavy rainfall days were analyzed

INDIA METEOROLOGICAL D

Month	Date	Santacruz	Colaba	Date/ Month	~		Location Name District (Area Affected)	Casualties(Human lives and	Livestock	Intensity
6	5	71.9	47.9			*				
6	27	116.3	36.9	26.06.1990	27.06.1990	Floods and Heavy Rains	Bombay	10	3	Heavy rains
6	28	105.2	86.2							
6	29	78.5	87.5							
8	11	88	54.2							
8	13	76.5	126.8							
8	14	67.5	0.4							
8	15	74.4	259	15.08.1990	15.08.1990	Floods and Heavy Rains	Bombay	2		Heavy rains
8	16	76.7	85.8							
9	25	147.1	97.4							
9	26	82.4	39.7							
6	9	351.5	396.8	07.06.1991	10.06.1991	Floods and Heavy Rains	Bombay and Thane	74	2550	Heavy rains
6	10	399	477.6	07.06.1991	10.06.1991	Floods and Heavy Rains	Bombay and Thane	74	2550	Heavy rains
7	5	65.1	2							
7	13	121.7	45.7							
7	17	100.3	9							
7	18	100.1	13.9							
7	27	72.2	2.8	27.07.1991	27.07.1991	Floods and Heavy Rains	Bombay	4		Heavy rains
7	28	132.6	5.4							
7	9	69.7	5.1							
7	18	109.2	4.5	18.07.1992		Floods and Heavy Rains	Bombay	7		Heavy rains
7	19	101.8	19.2	18.07.1992	19.07.1992	Floods and Heavy Rains	Bombay	7		Heavy rains
8	5	73.3	0.6							
8	12	215.4	39.1							

Cumulative Daily Rainfall D-1 D-3 D-2 26.06.1990 21-Jun 22-Jun 23-Jun 24-Jun 25-Jun 26-Jun CLB 20.5 23.7 1.1 123.1 2.9 15.08.1990 13-Aug 10-Aug 12-Aug 15-Aug CLB 67.5 20.5 346.9 54.2 12.3 126.8 0.4 116.8 17.08.1990 12-Aug 13-Aug 14-Aug 15-Aug 16-Aug 17-Aug 76.5 12.3 126.8 0.4 85.8

18-Aug

40.8

32.6

73.7

20-Aug

7.5

26.5

17.2

Single day heavy rainfall leading to flooding events increasing in the recent years

Interpretation of the Extra Property of the

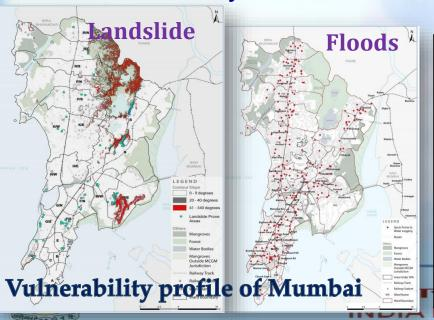
Correlating the Rainfall data & Disaster data: Impact Response Matrix

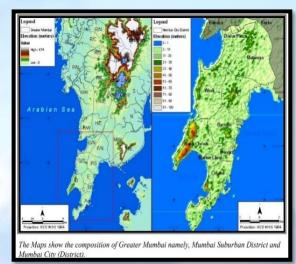
Single day / 2 consecutive heavy rainfall days leading to high impact events over Mumbai

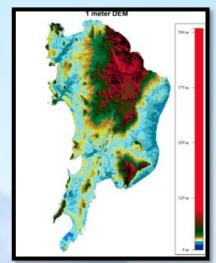
Rainfall category	Expected Impact	Action Suggested
Moderate rain (<6cm)	Traffic CongestionsSlippery roads	Nil
Heavy rain (7-11cm) with moderate to intense spell	 Localized flooding/water logging of low-lying areas Traffic Congestions 	Traffic may be regulated effectively
2 consecutive days of heavy rainfall (>= 12 cm in 48 hours)	 Localized flooding/water logging of low-lying areas Possibility of danger to very old buildings and unmaintained structures 	People living in very old buildings and unmaintained structures may take caution
Very heavy rainfall (12-20cm)	 Water logging/ flooding in many parts of low-lying area and river banks Localized and short-term disruption to municipal services (water, electricity, etc.) Major disruption of traffic flow. Major roads/local trains affected. Possibility of danger to very old buildings and unmaintained structures, falling of trees etc Closure of roads crossing low water bridges 	Traffic may be regulated effectively People living in very old buildings and unmaintained structures may take caution
Extremely heavy rainfall (>20 cm)	 Widespread and severe water logging/ flooding in most parts of low-lying area and also on river banks. Major disruption of traffic flow. Major roads/local trains and travel routes severely affected Localized and short-term disruption to municipal services (water, electricity, etc.) Possibility of danger to very old buildings and unmaintained structures, falling of trees etc Possibility of local landslides in elevated hilly areas Closure of roads crossing low water bridges 	Traffic may be regulated effectively People living in very old buildings and unmaintained structures may take caution

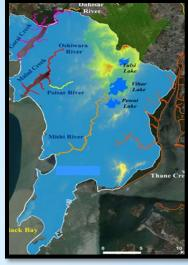
Collection of Impact Based Data for Mumbai

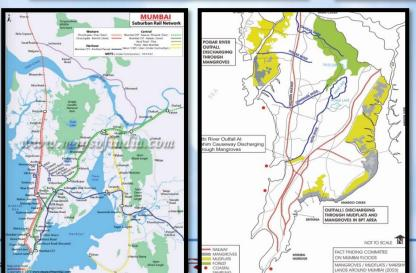
- 1. Meteorological Data
- 2. Geophysical data
- 3. Physical data
- 4. Socio-economic data
- 5. Vulnerability















Updated Impact Response Matrix

Minimal	Minor	Significant	Severe
•Slippery roads •Traffic Congestions •Increased travel times	 Localized flooding/water logging of low lying areas of city, western and eastern suburbs Traffic Congestions Increased travel times 	 Water logging/ flooding in many parts of low-lying areas in city, western and eastern suburbs Flooding/inundation of river banks (especially banks of Mithi River) and other major lakes in suburbs Major disruption of traffic flow Major roads and local trains affected. Flight operations may be affected. Inundation of coastal areas coinciding with high tides. Localized and short-term disruption to municipal services (water, electricity, etc.) Possibility of danger to very old buildings and unmaintained structures. Falling of trees/branches in gusty winds. Slum areas along railway track, coastal areas, river banks and drains may be severely affected Closure of roads crossing low water bridges Squally weather along the coast and rough Sea conditions 	 Water logging/ flooding in most parts of low-lying areas in city, western and eastern suburbs Flooding/inundation of river banks (especially banks of Mithi River) and other major lakes in suburbs. Severe disruption of traffic flow. Most roads/local trains and travel routes severely affected. Flight operations will be affected. Inundation of coastal areas coinciding with high tides Localized and short-term disruption to municipal services (water, electricity, etc.) Possibility of danger to very old buildings and unmaintained structures. Falling of trees/branches in gusty winds. Slum areas along railway track, coastal areas, river banks and drains may be severely affected Closure of roads crossing low water bridges Squally weather along the coast and rough Sea conditions Possibility of local landslides in elevated hilly areas of Kurla, Sakinaka, Chembur, Bhandup, Vikhroli, Ghatkopar and Mulund areas.
Action suggested			
• Nil	Traffic may be regulated effectively	 Traffic may be regulated effectively People living in very old buildings, unmaintained structures and river banks (specially banks of Mithi river) may take caution and move to safer places. 	 Traffic may be regulated effectively People living in very old buildings, unmaintained structures and river banks (specially banks of Mithiriver) may take caution and move to safer places. People in the affected areas may restrict their movement.




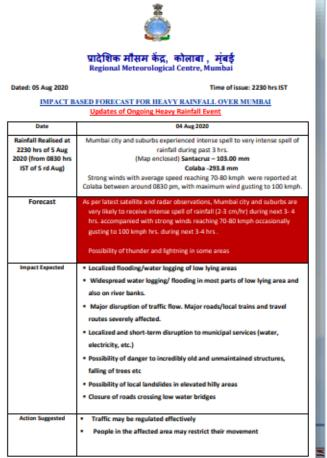
Forecasts and Warnings issued by IMD

☐ Impact based bulletins were also issued as per SOP followed by regular rainfall updates with possible impacts, till the event was over.

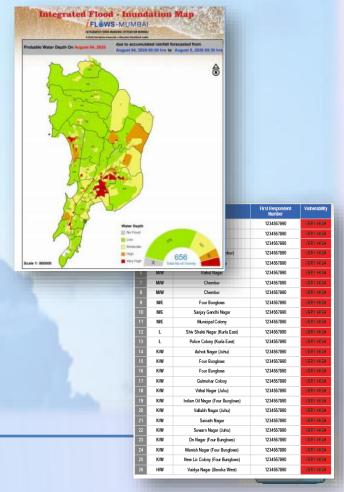
☐Flood guidance provided from

I – flows Mumbai were also provided to the state and Mumbai disaster management authorities.







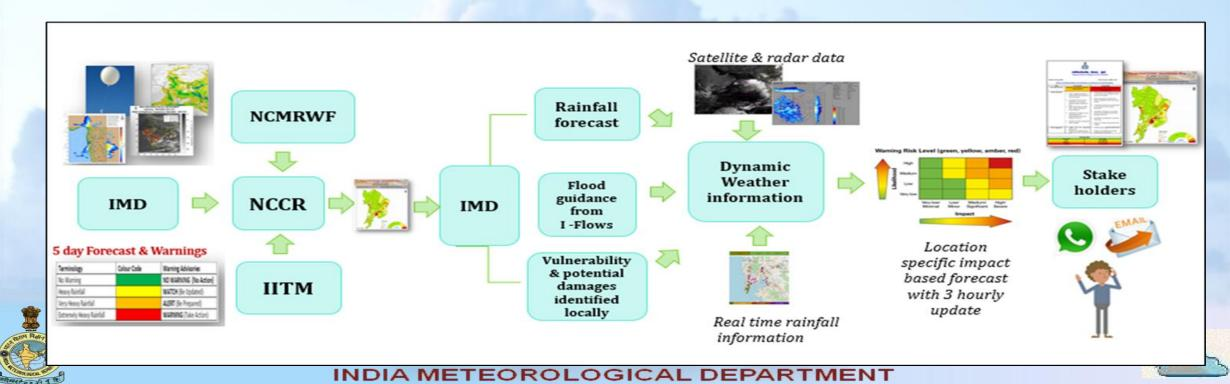


INDIA METEOROLOGICAL DEPARTMENT

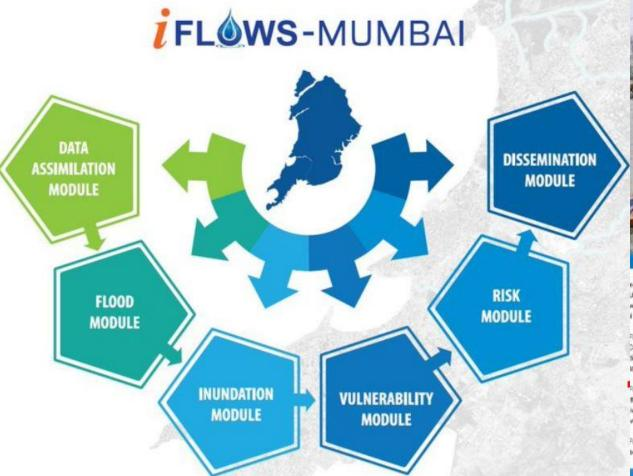
Impact Based Flood Forecasting Operational Set up

- 5 day district wise warning
- As per SOP, advisory/ alert 72 hrs prior to stake holders
- Impact Based Forecast Warning 24/48 hrs prior
- > 3 hourly IBF update throughout the event

Based on the rainfall forecast generated by IMD 5 day forecast, if the rainfall is expected to be "heavy" and more flood inundations models are run and ward wise
 I - flows flood guidance are generated by NCCR and sent to IMD.



Mega-city Integrated Flood warning System -A collaboration of stake holder-NCCR-IMD-IITM-NCRMWF-Municipal Authority -C-FLOWS and I-FLOWS for Chennai and Mumbai





e coastal city of Chennal is prone to flooding and in a bid to tackle and address the problem Jirban Flooding, the Ministry of Earth Sciences, and the Tarnii Nadu State Government, have religged a fully operational Chermai Flood Warning System (C-FLOWS)as a decision support I for relief and mitigation operations especially during flooding.

FLOWS will be hosted and made operational at the National Centre for Coastal Research DCR) with meteorological data inputs from the India Meteorological Department (IMD), sonal Centre for Medium Range Weather Forecasting (NCWRWF) and ocean state forecast is from the Indian National Centre for Ocean Information Services (INCOIS).

*LOWS has been developed by NCCR as a culmination of the project initiated by the office. the PSA, Govt, of India and premier Institutes like IT-Delhi, IIT-Madras and IRS-Anna iversity. Mirror images of C-FLOWS will be setup in the Office of the Commissioner of venue Administration, Greater Cheminal Corporation (GCC) and IMD.

FLOWS is one of the first operational system for urban flooding in the country and would be senefit to the State Covernment in the refiel and mitigation operations.


C-FLOWS - An Integrated WebGIS based Decision Support System to aid the Tamil Nadu Government in Flood Mitigation and Relief Operations



Chennal Smart City houses in GIS database of all datasets pertaining to Chennal (administrative boundaries, infrastructure, drainage, buildings etc) that can be used for planning and management purposes at all times.



This medule houses the Fland Inundation Library from which the impart system selects the sleets' scenario based on the forecasted rainful and titol coeditions. Simultaneously models will also be sur in real time based



A 3D SSS hased visualisation madule-dropes the inundation scenarios on the urban landscape for better visualization of the fixeded and son fooded areas.

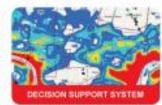


Online Data Hub is a data input modely that receiv Meteorological data, sonan state data, field: observations. satelite data, discharge and flow data from various



Three mobile based applications are built into the system as a port of the operations related to

1. Fixed Preparedness 2. Floot Management



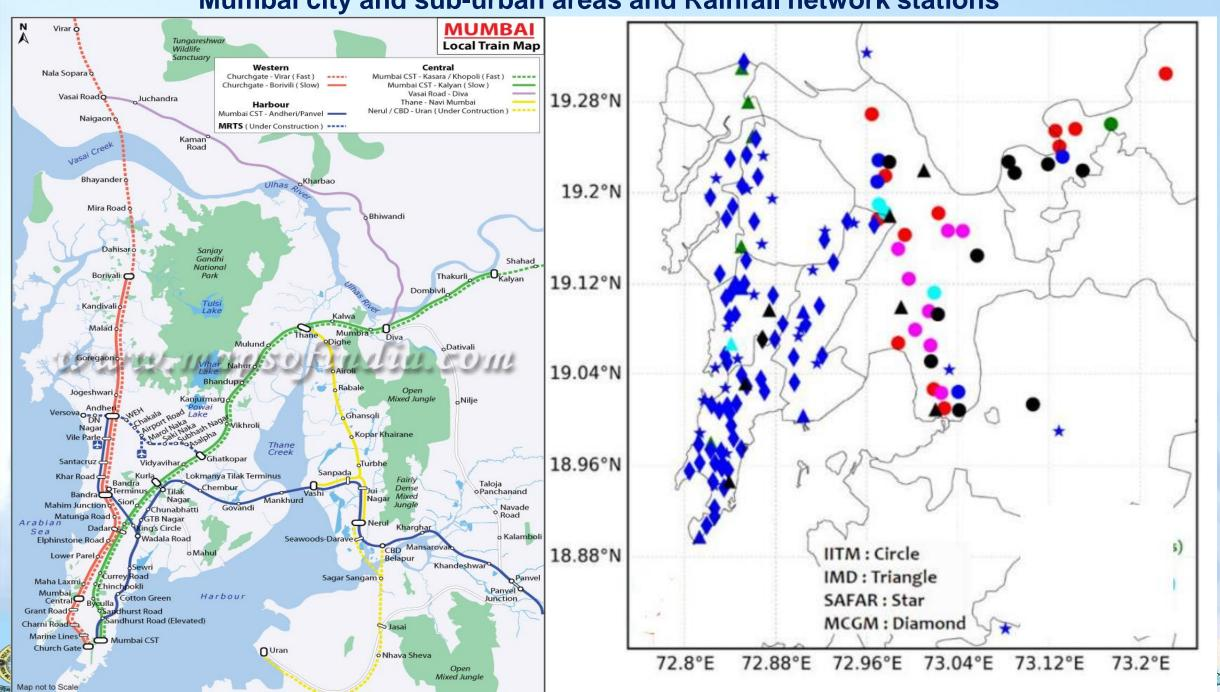
related to nontiveles inundations, severely affected locations, flood depth, insvenient and mubilisation of







Mumbai city and sub-urban areas and Rainfall network stations



Integrated FLood Warning System (IFLOWS)-MUMBAI

- Developed by: Ministry of Earth Sciences (MoES), in coordination with the Municipal Corporation of Greater Mumbai (MCGM).
- Working: Comprises of 7 modules
 - Data assimilation
 - Flood & inundation
 - Vulnerability
 - Risk
 - Dissemination
 - Decision Support System (DSS)
- Weather forecasts from NCMRWF & IMD and field data from the rain gauge network stations.

Benefits: This will boost the city's resilience by providing early warning for flooding specially during high rainfall events and cyclones.

☐ GIS based DSS

- Land topography, land use, infrastructure, population, lakes, creeks
- •River **bathymetry** of all rivers (Mithi, Dahisar, Oshiwara, Poisar & Ulhas.
- ☐ The system has provisions to capture the city drainage data and predict the areas of flooding.

DAILY RAINFALL OVER MUMBAI FROM JUNE 2021

400.0
380.0
380.0
380.0
380.0
280.0
280.0
280.0
180.0
180.0
180.0
180.0
180.0
180.0
180.0
180.0
180.0
180.0
180.0
180.0
180.0
180.0
180.0
180.0
180.0
180.0
180.0
180.0
180.0
180.0
180.0
180.0
180.0
180.0
180.0
180.0
180.0
180.0
180.0
180.0
180.0
180.0
180.0
180.0
180.0
180.0
180.0
180.0
180.0
180.0
180.0
180.0
180.0
180.0
180.0
180.0
180.0
180.0
180.0
180.0
180.0
180.0
180.0
180.0
180.0
180.0
180.0
180.0
180.0
180.0
180.0
180.0
180.0
180.0
180.0
180.0
180.0
180.0
180.0
180.0
180.0
180.0
180.0
180.0
180.0
180.0
180.0
180.0
180.0
180.0
180.0
180.0
180.0
180.0
180.0
180.0
180.0
180.0
180.0
180.0
180.0
180.0
180.0
180.0
180.0
180.0
180.0
180.0
180.0
180.0
180.0
180.0
180.0
180.0
180.0
180.0
180.0
180.0
180.0
180.0
180.0
180.0
180.0
180.0
180.0
180.0
180.0
180.0
180.0
180.0
180.0
180.0
180.0
180.0
180.0
180.0
180.0
180.0
180.0
180.0
180.0
180.0
180.0
180.0
180.0
180.0
180.0
180.0
180.0
180.0
180.0
180.0
180.0
180.0
180.0
180.0
180.0
180.0
180.0
180.0
180.0
180.0
180.0
180.0
180.0
180.0
180.0
180.0
180.0
180.0
180.0
180.0
180.0
180.0
180.0
180.0
180.0
180.0
180.0
180.0
180.0
180.0
180.0
180.0
180.0
180.0
180.0
180.0
180.0
180.0
180.0
180.0
180.0
180.0
180.0
180.0
180.0
180.0
180.0
180.0
180.0
180.0
180.0
180.0
180.0
180.0
180.0
180.0
180.0
180.0
180.0
180.0
180.0
180.0
180.0
180.0
180.0
180.0
180.0
180.0
180.0
180.0
180.0
180.0
180.0
180.0
180.0
180.0
180.0
180.0
180.0
180.0
180.0
180.0
180.0
180.0
180.0
180.0
180.0
180.0
180.0
180.0
180.0
180.0
180.0
180.0
180.0
180.0
180.0
180.0
180.0
180.0
180.0
180.0
180.0
180.0
180.0
180.0
180.0
180.0
180.0
180.0
180.0
180.0
180.0
180.0
180.0
180.0
180.0
180.0
180.0
180.0
180.0
180.0
180.0
180.0
180.0
180.0
180.0
180.0
180.0
180.0
180.0
180.0
180.0
180.0
180.0
180.0
180.0
180.0
180.0
180.0
180.0
180.0
180.0
180.0
180.0
180.0
180.0
180.0
180.0
180.0
180.0
180.0
180.0
180.0
180.0
180.0
180.0
180.0
180.0
180.0
180.0
180.0
180.0
180.0
180.0
180.0
180.0
180.0
180.0
180.0
180.0
180.0
180.0
180.0
180.0
180.0
180.0
180.0
180.0
180.0
180.0
180.0

SOP-Four stage City IBF from 2023

- Four-stage Impact Based early warning System using all objective and automated integrated products for end to end solutions and to effectively help disaster mangers and other stake holders, to manage all urban Heavy Rainfall events and associated urban floods for all Major Cities of India
- Stage -1: Heavy rainfall Advisory(Watch)-(3-4 days lead time with 12-h udpates)
- > Stage-2: Heavy rainfall Alert (48 hours prior to the occurrence of the event at 12 hourly updates)
- ➤ Stage-3: Heavy rainfall Warning and IBF from likely flash floods (24 hours prior to the occurrence of the event at 06/12-hourly updates
- Stage-4: 12-Hours prior to occurrences of maximum rainfall spell and color coded IBF from likely flash floods).
- ➤ All these informations and warnings are delivered, at Disaster mangers Desk for timely decision at real time, at lead time 3-12 hours, with guidance at 3-5 days lead period, for taking early actions
- ✓ Actions to divert the traffic/closed the flooded roads, and all other safety actions well in advance before flood hits an area.
- ✓ Luses all latest digital dissemination system like CAP, API, WhasAPP, etc for timely dissemination to users



Impact Based Forecast Format



प्रादेशिकमौसमकेंद्र, कोलाबा , सुंबई

Regional Meteorological Centre, Mumbai

Dated: 03 Aug 2020 Time of issue: 1300 hrs IST

IMPACT BASED FORECAST FOR HEAVY RAINFALL OVER MUMBAI

Date	03 Aug 2020	04 Aug 2020
Forecast& Warning	Heavy to very heavy rainfall at isolated places	Heavy to very heavy rainfall at a few places with extremely heavy rainfall at isolated places
Impact Expected	Water logging/ flooding in many parts of low lying area and river banks	 Widespread water logging/ flooding in most parts of low lying area and also on river banks.
	 Localized and short term disruption to municipal services (water, electricity, 	 Major disruption of traffic flow. Major roads/local trains and travel routes
	 etc.) Major disruption of traffic flow. Major roads/local trains affected. 	 Localized and short term disruption to municipal services (water, electricity,
	Possibility of danger to very old buildings and unmaintained structures,	 Possibility of danger to incredibly old and unmaintained structures, falling of trees etc.
	falling of trees etc	 Possibility of landslides in elevated hilly areas
	 Closure of roads crossing low water bridges 	 Closure of roads crossing low water bridges
Action Suggested	 Traffic may be regulated effectively 	 Traffic may be regulated effectively
	 People in the affected area may restrict their movement 	 People in the affected area may restrict their movement

COLOR CODES		
Very Low	No action	
Low	Be updated	
Medium	Be prepared	
High	Take Action	



प्रादेशिक मौसम केंद्र, कोलाबा, मुंबई

Regional Meteorological Centre, Mumbai

Dated: 04/08/2020


me of issue: 0230 hrs

IMPACT BASED FORECAST FOR HEAVY RAINFALL OVER MUMBAI

Updates of Ongoing Heavy Rainfall Event

Date	04 Aug
Rainfall Realised at 0230 hrs	
	Mumbai city and suburbs experienced intense spell of rainfall
of 4 Aug 2020	during past 3 hrs. (Map enclosed)
(from 0830 hrs IST of 3 rd Aug)	
Forecast	As per latest satellite and radar observations, Mumbai city and
	suburbs are very likely to receive very intense spell of rainfall
	(3-5 cm/hr) during next 3-4 hrs.
Impact Expected	Widespread water logging/ flooding in most parts of low
	lying area and also on river banks.
	Major disruption of traffic flow. Major roads/local trains and
	travel routes severely affected.
	·
	 Localized and short-term disruption to municipal services
	(water, electricity, etc.)
	,
	Possibility of danger to incredibly old and unmaintained
	structures, falling of trees etc
	Possibility of local landslides in elevated hilly areas
	-1 ossibility of local landshaces in elevated hilly areas
	Closure of roads crossing low water bridges
	and the state of t
Action Suggested	Traffic may be regulated effectively
Action Suggested	- Traine may be regulated effectively
	- Panela in the offerted area may restrict their may area
	People in the affected area may restrict their movement

COLOR CODES		
Very Low	No action	
Low	Be updated	
Medium	Be prepared	
High	Take Action	



Legends:

Rainfall Intensity					
Terminology	Rainfall Range	Terminology	Rainfall Range		
Light Spell	1 cm /hr	Very Intense Spell	3-5 cm/hr		
Moderate Spell	1-2 cm/hr	Extremely Intense Spell	5-10 cm/hr		
Intense Spell	2-3 cm/hr	Cloud Burst	>10 cm/hr		

Rainfall Categories			
Terminology	Rainfall (in mm)	Terminology	Rainfall (in mm)
Very Light Rainfall	Trace- 2.4	Heavy Rainfall	64.5-115.5
Light Rainfall	2.5-15.5	Very Heavy Rainfall	115.6-204.4
Moderate Rainfall	15.6-64.4	Extremely Heavy Rainfall	>=204.5

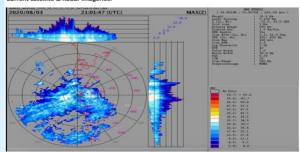
egional Weather Forecasting Centre

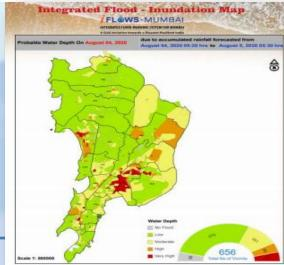
RMC Mumbai

Phone: +91 022 22150431/22174719/22174735

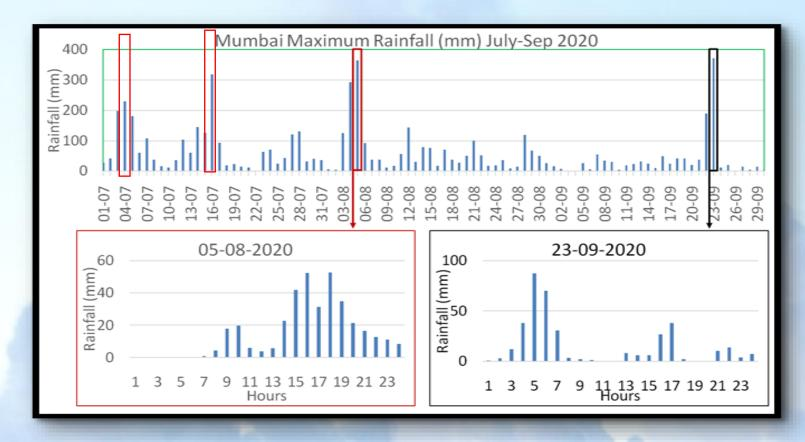
Rainfall during past 3 hours: | Sam | Shour |

urrent satellite & Radar Imageries





Mumbai Monsoon 2020



- ➤ 4 high impact events over Mumbai during monsoon 2020
- > IBF was issued on all 4 occasions
- ➤ 43 Impact Based Forecast bulletins issued





Extremely heavy rainfall event over Mumbai & around 4-6 Aug 2020

With the active monsoon conditions and development of a low-pressure system over North Bay of Bengal, the entire coastal belt of Konkan including Mumbai received an intense rainfall spell during the period 4-6 Aug 2020.

□Santacruz recorded 24 hr accumulated rainfall of 268.6mm, 84.3mm and 162.3mm consecutively during 4-6 Aug 2020

□Colaba recorded 252.2mm, 53.2mm and 331.8mm consecutively.







Forecasts and Warnings issued by IMD

□Very good feedback was received from the user's side including general public, media and other stake holders for timely communication of severe weather warnings in advance.

□Press Releases were issued from 1st Aug 2020 indicating the possibility of high impact event over the region.









Press Release Dated: 3/08/2020


North Bay of Bengal around 4th August 2020, the rainfall intensity is very likely to over Konkan including Mumbai and adjoining ghat areas of Madhya Maharashtra

- A Low-Pressure Area is likely to form over north Bay of Bengal by 04th August 2020. The east-west shear zone now runs roughly along Lat.16°N between 5.8 km & 7.6 km
- A cyclonic circulation lies over East-central Arabian Sea off north Maharashtra coast

on remained widespread vigorous over Konkan vesterday with heavy to very rainfall a many places and isolated extremely heavy falls. Extremely heavy rainfall also occurred at isolated places in the ghat areas of Madhya Maharashtra. Mumbai also experienced scattered heavy to very heavy rainfall yesterday. The intense rainfall activity over the region is expected till 6th Aug 2020 with gradual reduction thereafter

Realized Rainfall over Mumbai and around:

Mumbai received widespread rainfall with scattered heavy to very heavy rainfall. The



· The well-marked low pressure area over northwest Bay of Bengal off north Odisha-West Bengal coasts along with associated cyclonic circulation extending upto upper





Forecasts and Warnings issued by IMD

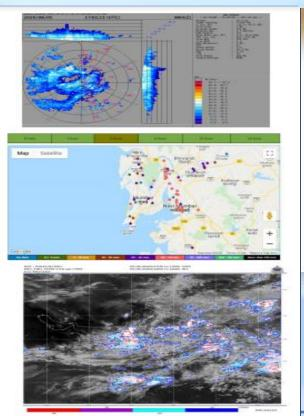
☐ Impact based bulletins were also issued as per SOP followed by regular rainfall updates with possible impacts, till the event was over.

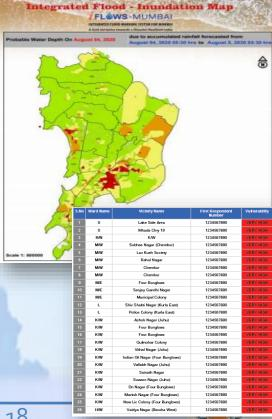
☐Flood guidance provided from

I – flows Mumbai were also provided to the state and Mumbai disaster management authorities.










भारत मौसम विज्ञान विभाग INDIA METEOROLOGICAL DEPARTMENT

Forecasts and Warnings Issued

Mumbai & around Extremely Heavy Rainfall on 5th
-6th Aug 2020 with Flood Guidance and IBF

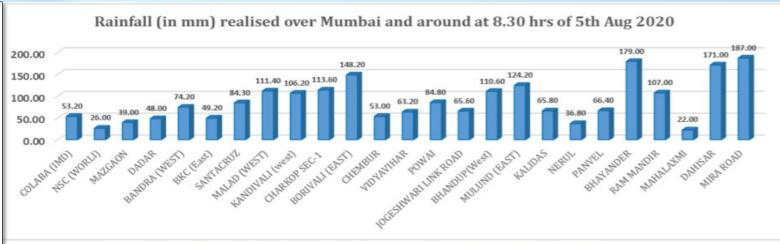






Rainfall Verification

District		3-Aug-20 Mon	4-Aug-20 Tue	5-Aug-20 Wed	6-Aug-20 Thu	7-Aug-20 Fri
Thane	Antensity	Heavy to very heavy rain at isolated places.	Extremely heavy rain at isolated places.	Extremely heavy rain at isolated places.	Heavy to very heavy rain at isolated places.	Light to moderate rain
	Probability	Very Likely	Very Likely	Very Likely	Likely	Likely
Mumbai	Antenady	Heavy to very heavy rain at isolated places.	Extremely heavy rain at isolated places.	Extremely heavy rain at isolated places.	Heavy to very heavy rain at isolated places.	Light to moderate rain
	Probability	Very Likely	Very Likely	Very Likely	Likely	Likely
Raigad	Antonially	Extremely heavy rain at isolated places.	Estremely heavy rain at isolated places.	Extremely heavy rain at isolated places.	Heavy to very heavy rain at isolated places.	Heavy rain at isolated places.
	Probability	Very Likely	Very Likely	Very Likely	Likely	Likely
Ratnagiri	Intensity	Entremely heavy rain at isolated places.	Extremely heavy rain at isolated places.	Heavy to very heavy rain at a few places.	Heavy to very heavy rain at isolated places.	Heavy to very heavy rain at isolated places.
	Probability	Very Likely	Very Likely	Very Likely	Likely	Likely



24 hour rainfall (in mm) realised at 8.30 hrs IST of 6th Aug 2020

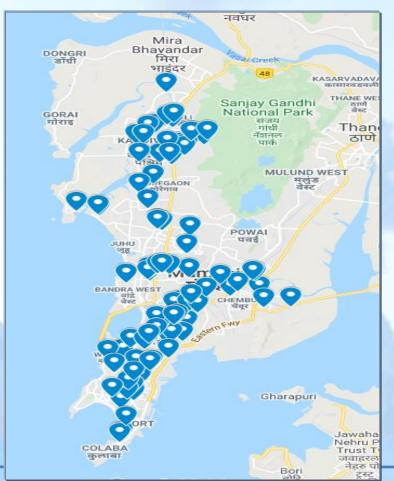


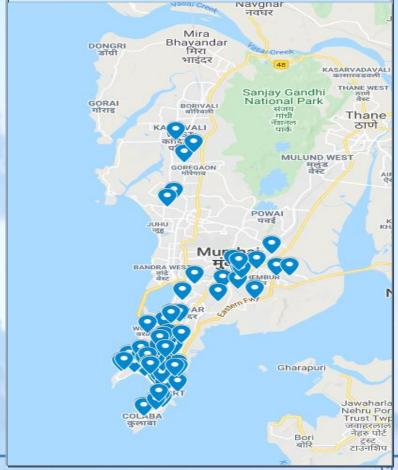




Validation Based on MCGM Flood Point data

Flood points observed during 4^{th-} 5th Aug 2020 showing extensive floods as indicated in the impact











प्रादेशिकमौसमकेंद्र, कोलाबा, मुंबई

Regional Meteorological Centre, Mumbai

Dated: 03 Aug 2020

Time of issue: 1300 hrs IST

IMPACT BASED FORECAST FOR HEAVY RAINFALL OVER MUMBAI

Date	03 Aug 2020	04 Aug 2020
Forecast& Warning	Heavy to very heavy rainfall at isolated places	Heavy to very heavy rainfall at a few places with extremely heavy rainfall at isolated places
Impact Expected	Water logging/ flooding in many parts of low lying area and river banks Localized and short term disruption to municipal services (water, electricity, etc.) Major disruption of traffic flow. Major roads/local trains affected. Possibility of danger to very old buildings and unmaintained structures, falling of trees etc Closure of roads crossing low water bridges	Widespread water logging/ flooding in most parts of low lying area and also on river banks. Major disruption of traffic flow. Major roads/local trains and travel routes Localized and short term disruption to municipal services (water, electricity, Possibility of danger to incredibly old and unmaintained structures, falling of trees etc. Possibility of landslides in elevated hilly areas Closure of roads crossing low water bridges
Action Suggested	Traffic may be regulated.	To the second and affectively
Action suggested	Traffic may be regulated effectively People in the affected area may restrict their movement	 Traffic may be regulated effectively People in the affected area may restrict their movement



Based on Media Reports

हाराष्ट्र के मुंबई में रविवार यानी कि 5 जुलाई को तेज बारिश हो रही है जिसकी वजह से मुंबई के कई हिस्सों जल भराव शुरू हो गया है. मुंबई के वडाला एंटोप हिल, सांताक्कुज वकोला पुलिस स्टेशन के नजदीकी क्षेत्रों सड़कों और घरों में भी पानी भर गया है. वहीं शनिवार को मुंबई में काफी बारिश हुई थी और रविवार सुबह भी मुंबई के कई हिस्सों में बारिश हो रही है. इसी बीच मुंबई में एक बार फिर तेज बारिश शुरू हो गई है. ो में एक फ्लाइट को हैदराबाद एयरपोर्ट पर लैंड कराया गया है.

COLOR CODES		
Very Low	No action	
Low	Be updated	
Medium	Be prepared	
High	Take Action	

Widespread water logging in Low lying areas & River banks inundated



S.No	Ward Name	Vicinity Name	First Respondent Number	Vulnerability		
1	S	Lake Side Area	1234567890	VERY HIGH		
2	S	Mhada Clrry 19	Mhada Clrry 19 1234567890			
3	R/N	K/W	1234567890	VERY HIGH		
4	M/W	Subhas Nagar (Chembur)	1234567890	VERY HIGH		
5	M/W	Lav Kush Society	1234567890	VERY HIGH		
6	M/W	Rahul Nagar	1234567890	VERY HIGH		
7	M/E	Four Bunglows	1234567890	VERY HIGH		
8	WE	Sanjay Gandhi Nagar	1234567890	VERY HIGH		
9	WE	Municipal Colony	1234567990	VERY HIGH		
10	K/W	Gulmohar Colony	1234567890	VERY HIGH		
11	K/W	Four Bunglows	Bunglows 1234567890			
12	K/W	Four Bunglows	VERY HIGH			
13	H/W	Vaidya Nagar (Bandra West)	VERY HIGH			
14	G/S	Dighe Nagar (Parel) 1234567890				
15	G/S	BDD Chawl Lower Parel 1234567890		VERY HIGH		
16	E	Siddharth Nagar 1234567890		VERY HIGH		
17	E	RBI Staff Colony 1234567890		VERY HIGH		
18	A	Mantralaya	1234567890	VERY HIGH		
19	A	Church Gate	1234567890	VERY HIGH		
20	A	Church Gate	1234567890	VERY HIGH		
21	S & M/W	Tilak Nagar, Kurla East	1234567890	HIGH		
22	S	Vikhroli East	1234567890	HIGH		
23	R/S	Sameta Negar	1234567890	HIGH		
24	P/S	Cama Indi Eastate-goregaon East	1234567890	HIGH		
25	P/N	Gaikwad Nagar	1234567890	HIGH		
26	N	Vikhroli East	1234567890	HIGH		

Based on Media Reports



Water-logging was reported in low-lying areas of Chembur, Parel, Hindmata, Wadala and other are
of Mumbai. In pic: Areas around Oval Maidan and Churchgate were also flooded. (Express photo)

Mumbai Rains: RP rescue around 200 people stranded between Masjid Bunder and Byculla stations

By Swapnil Mishra

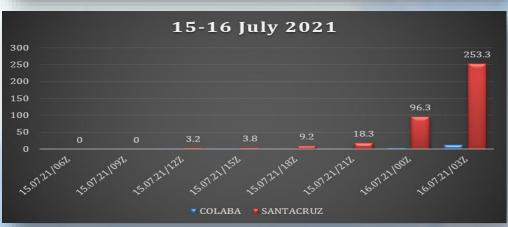






Extreme Rainfall Events over Mumbai in 2021







Intense to very intense spells during very short duration Highly localized activity





Continuous Monitoring with Nowcast updates & Impact Based Forecast Updates



प्रादेशिकमौसमकेंद्र, कोलाबा , मुंबई

Regional Meteorological Centre, Mumbai

7 July 2021 Time of issue: 2230 hrs

IMPACT BASED FORECAST FOR HEAVY RAINFALL OVER MUMBAI

Updates of Ongoing Heavy Rainfall Event

Rainfall Realised at 2230 hrs (from 0830 hrs IST of 17 July 2021)	Miumbai city and suburbs experienced light to moderate spell of rainfall during past 3 hrs. Santacruz (AWS) – 12 mm , Colaba (AWS) – 4.5 mm , Ram Mandir -19 mm , Juhu Airport – 11.5mm				
Forecast for next 3-4 hours	As per latest observations, Mumbai city and suburbs are very likely to experience thunderstorm accompanied with lightning, gusty winds and moderate to intense spells of rainfall with during next 3-4 hours.				
24 hours Warning for Mumbai (valid from 8.30 hrs of the day to 8.30 hrs of next day)	Heavy rainfall very likely at isolated places. Possibility of thunder/lightning at isolated places.				
Impact Expected	Water logging in some parts of low lying areas. Localized and short term disruption to essential municipal services (water, electricity, etc.) Disruption of traffic flow. Increased travel times. Possibility of danger to very old buildings and unmaintained structures.				

COLOR CODES					
	Very Low	No action			
	Low	Be updated			
	Medium	Be prepared			
		- 1 - 1			

People in the affected area may restrict their



प्रादेशिकमौसमकेंद्र, कोलाबा , मुंबई

Regional Meteorological Centre, Mumbai

ted: 18 July 2021 Time of issue: 0100 hr

IMPACT BASED FORECAST FOR HEAVY RAINFALL OVER MUMBAI

Updates of Ongoing Heavy Rainfall Event

Rainfall Realised at 2330 hrs IST of 17 July 2021 (from 0830 hrs IST of 17 July 2021)	Mumbai city and suburbs experienced moderate to intense spell of rainfall during past 3 hrs. Colaba – 64.0 mm, Santacruz -17.0 mm, Juhu Airport-13.5 mm, Mira Road-10.0 mm, Ram Mandir-20.5 mm				
Forecast for next 3-4 hrs	As per latest observations, Mumbai city and suburbs are ver likely to experience thunderstorm accompanied with lightning gusty winds and intense to very intense spells of rainfall durin next 3-4 hours.				
Warning for 24 hours (from 0830 hrs of the day to 0830 hrs of next day)	Heavy to very heavy rainfall at a few places with possibility of thunder/lightning and gusty winds.				
Impact Expected	Water logging in many parts of low lying areas and river banks Disruption of traffic flow. Increased travel times				
	Major roads and local trains affected.				
	 Possibility of danger to very old buildings and unmaintained structures 				
	 Occasional gusty winds with speed reaching 45-55 gusting to 60 kmph along and off the coast resulting in possibilities of damage to vulnerable /temporary structures. 				
	Rough Sea conditions along the coast. Possibility of cloud to ground lightning.				
Action Suggested	Traffic may be regulated effectively People staving in vulnerable places may take caution.				

COLOR CODES					
Very Low	No action				
Low	Be updated				
Medium	Be prepared				
High	Take Action				



प्रादेशिकमौसमकेंद्र, कोलाबा , मुंबई


Regional Meteorological Centre, Mumba


Dated: 18 July 2021


IMPACT BASED FORECAST FOR HEAVY RAINFALL OVER MUMBAI


Updates of Ongoing Heavy Rainfall Event

	tes of Ongoing Heavy Rannan Event
Rainfall Realised at 0300 hrs IST of 18 July 2021 (from 0830 hrs IST of 17 July 2021)	Mumbal city and suburbs experienced intense to very intense spell of rainfall during past 3 hrs. Colaba (AWS) –174.5 mm, Santacruz -213 mm, Juhu Airport- 197.5mm, Bandra-197.5 mm, Bhayander -164.5mm, Ram Mandir171.5mm, Mahalaxmi – 154.5mm
Forecast for next 3-4 hrs	As per latest observations, Mumbai city and suburbs are very likely to experience intense to very intense spells of rainfall (greater intensity towards northern parts of suburbs) during next 3-4 hours. Possibility of thunder/lightning and gusty winds in some areas.
Warning for 24 hours (from 0830 hrs of the day to 0830 hrs of next day)	Heavy to very heavy rainfall at a few places with extremely heavy rainfall at isolated places Possibility of thunder/lightning and gusty winds.
Impact Expected	Water logging/inundation in most parts of low lying areas and river banks Disruption to road, rail, air and ferry transport. Major roads and local trains affected. Possibility of flash floods coinciding with high tide. Local disruption of municipal services (Water, electricity etc.) Flow of water over low-lying roads and bridges. Possibility of danger to very old buildings and unmaintained structures Occasional gusty winds with speed reaching 45-55 gusting to 60 kmph along and off the coast resulting in possibilities of damage to vulnerable /temporary structures.













Evaluation of the IBF issued for Mum MUNIBAL NEWS

Warning for 24 hours (from 0830 hrs of the day to 0830 hrs of next day)	Heavy to very heavy rainfall at a few places with extremely heavy rainfall at isolated places Possibility of thunder/lightning and gusty winds.
Impact Expected	 Water logging/inundation in most parts of low lying areas and river banks Disruption to road, rail, air and ferry transport. Major roads and local trains affected. Possibility of flash floods coinciding with high tide. Local disruption of municipal services (Water, electricity etc.) Flow of water over low-lying roads and bridges. Possibility of danger to very old buildings and unmaintained structures Occasional gusty winds with speed reaching 45-55 gusting to 60 kmph along and off the coast resulting in possibilities of damage to vulnerable /temporary structures.
	 Landslide/Mudslides and rock falls in vulnerable areas.
Action Suggested	Rough Sea conditions along the coast. Possibility of cloud to ground lightning. Traffic may be regulated effectively
	People staying in vulnerable places may take caution.

Mumbai rains LIVE: 25 die in multiple incidents, Maharashtra CM calls high-level meeting



Mumbai: Commuters wade through a waterlogged road at Dadar after heavy rains in Mumbai, Sunday, July 18, 2021. (PTI)

Mumbai: Following heavy rains in Maharashtra, Mumbai's Powai lake has started overflowing, the Brihanmumbai Municipal Corporation said on Saturday.

As per the release by BMC, "Powai Lake, one of the most important artificial lakes in the BMC area, has started flowing at around 3 pm today. The same lake was completely flooded on July 5 last year. Considering this, this year the

lake has started filling up and flowing about 24 days earlier than last year."

BCCL 2021. ALL RIGHTS RESERVED

22 dead, several injured in Mumbai landslides after heavy rains

Mumbai reported heavy rainfall overnight especially between 12am to 2am leading to waterlogging in several areas of the city.

UPDATED ON IUL 18, 2021 01:46 PM IST



Several people were killed after a wall collapsed on some shanties in Chembur's Bharat Nagar area due to a landslide in Mumbai. (HT Photo/Satish Bate)

At least 22 people were killed and several others injured in Mumbai and one of its suburbs after they were trapped under houses that collapsed due to landslides following heavy rains that lashed the city and nearby areas on Saturday night and on Sunday morning, officials said.

Mumbai rain: 25 people died in rain-related incidents as incessant heavy downpour overnight during a major

thunderstorm pummeled Mumbai. The Western Railway and Central Railway briefly suspended suburban train services in Mumbai after the heavy rains, and many long distance train

people died as a compound wall came crashing down on some houses located on a hillock after a landslide, a fire official said. The retaining wall of the Bharatnagar locality in Mumbai's Mahul area collapsed at 1 am.

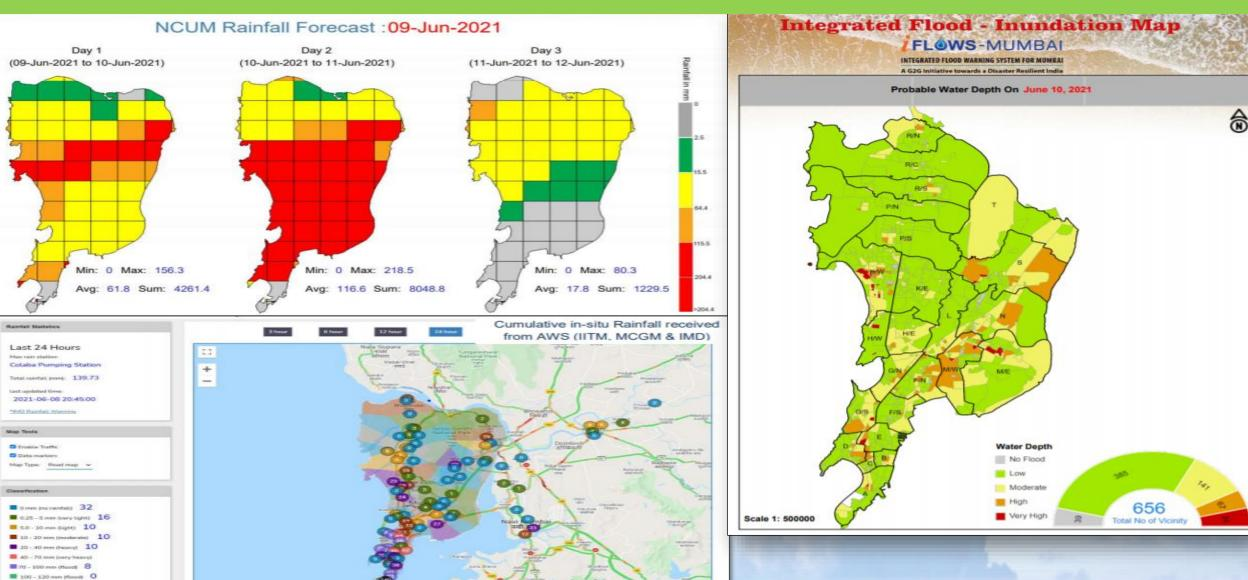








Integrated Flood Warning System (i-Flows Mumbai)

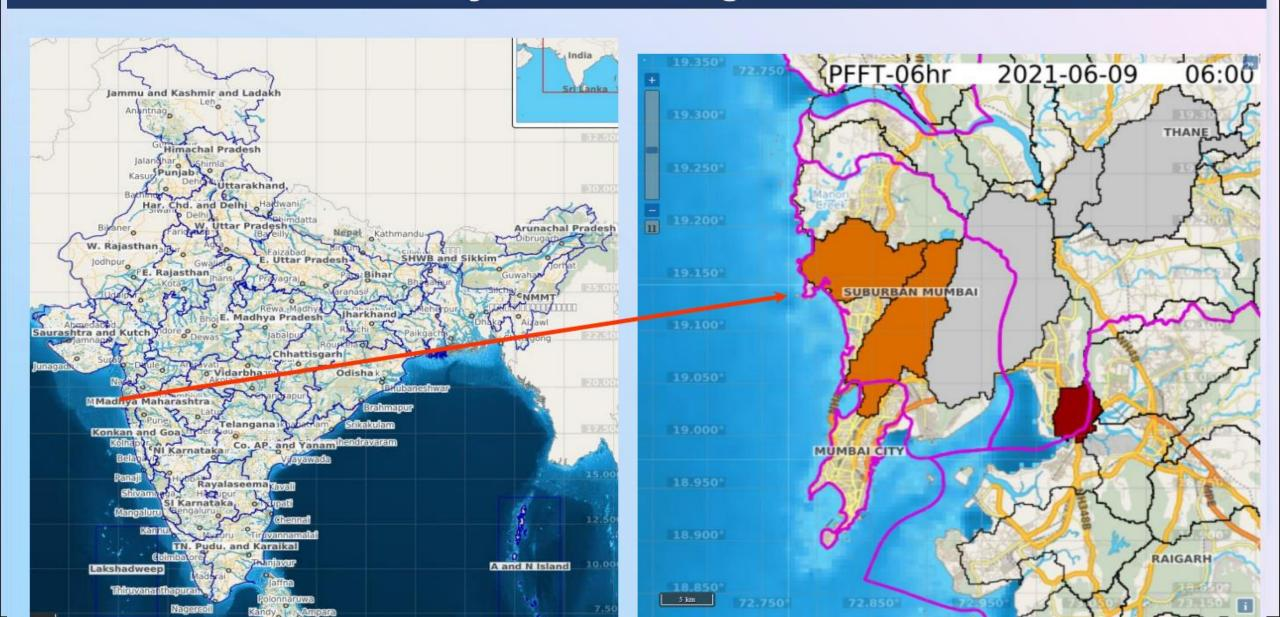






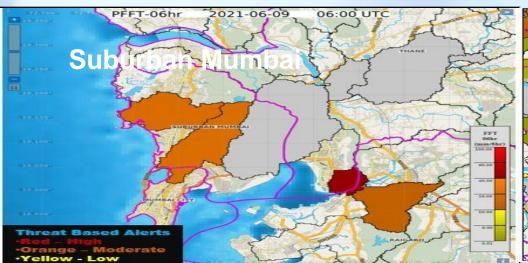
South Asia Flash Flood Guidance System Products

Flash Flood Case Study: Mumbai & Neighbourhoods on 09.06.2021



South Asia Flash Flood Guidance System

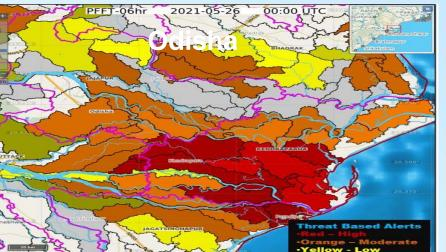
Flash Flood Threat for Mumbai on 9 June **2021** – Rainfall received: **210** mm in **24** hours.



Roads waterlogged, rail services hit as heav]people living in darkness as cyclone rain lashes Mumbai | See photos, videos



Flash Flood Threat for Odisha on 26 May 2021 - Rainfall received: 300 mm in 24 hours.



Trees uprooted, roads flooded, Yaas batters Odisha



BALASORE: Trees and electric poles were uprooted, low-lying areas inundated while kutcha F (houses were badly damaged as Cyclone Yaas left a trail of destruction in Odisha's coastal districts of Balasore and Bhadrak on Wednesday

- watersheds 30000 with **4X4** km resolution.
- Flood Flash **Threat** issued for next hours.
- Flash Flood Risk is issued up to next 36 hours.

System put in operations with effect from 23 October 2020.



City IBFW-Heavy rainfall-SOP in place over 30 major cites since July 2020



- Four Stages of Forecast and Warning System
- » Stage -1: Heavy rainfall Advisory(Watch)-(3-5 days lead time with 12-h udpates)
- » Stage 2: Heavy rainfall Alert (1-3 days lead time with 12-h updates)
- » Stage-3: Heavy rainfall Warning (24 hours prior to the occurrence of the event at 06/12- hourly updates) with IBFW
- » Stage-4: Heavy rainfall Warning (6-12 hours prior to the occurrence of the event at 01/03- hourly updates) with IBFW



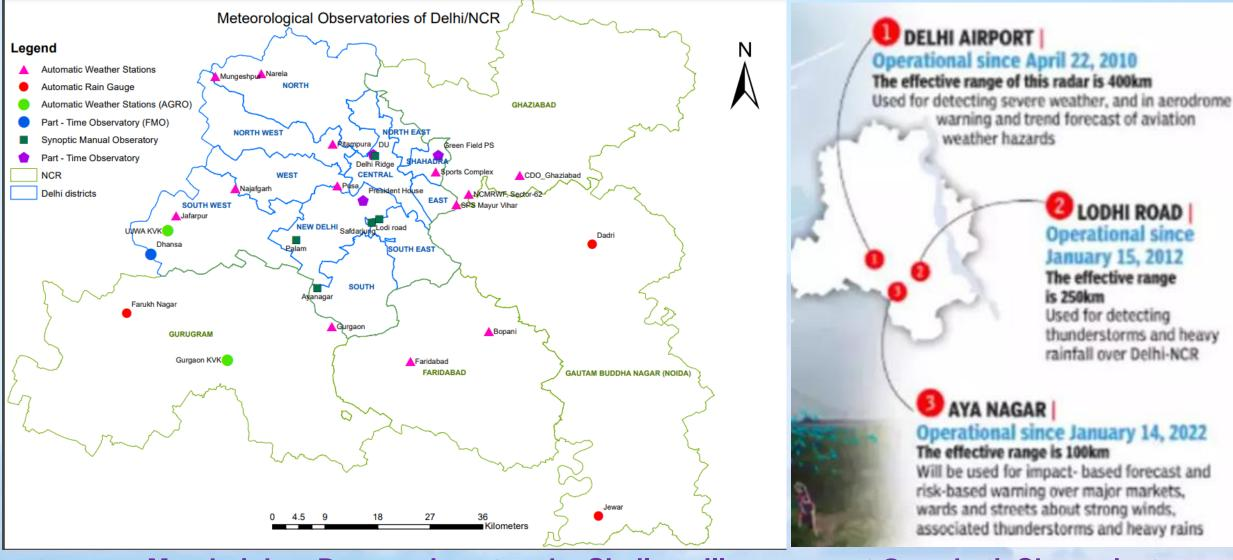


Issue, Challenges and Suggestions





Delhi NCR- Surface Rainfall stations(IMD) with DWRs





Mumbai- has Dense rain networks-Similar will come up at Guwahati, Chennai, etc

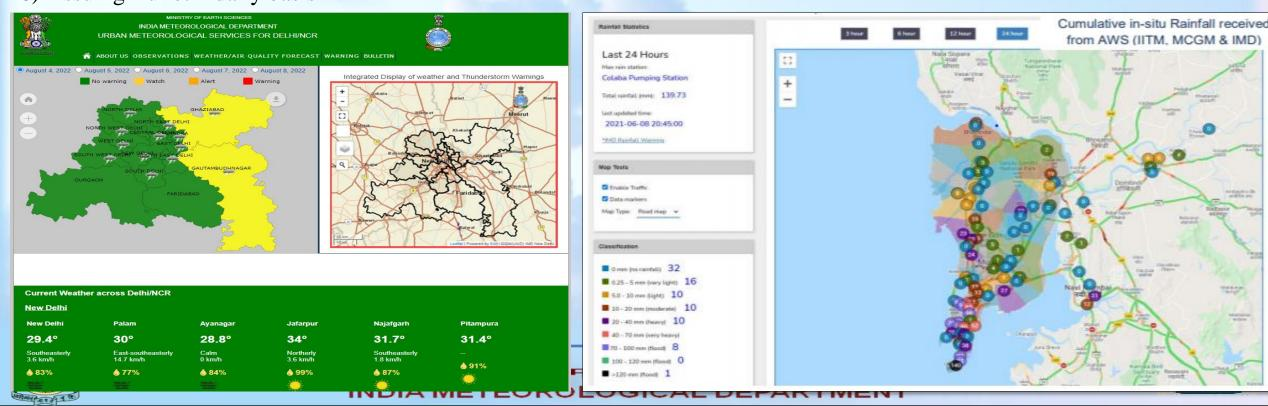




Urban Meteorological Services and Web-portal-Delhi NCR

Setting up High Density Meso-network and high resolution Modeling framework for major cities for Early Weather and Air pollution Monitoring/Forecast

- 1) Current Weather Observations
- 2) Current Air quality Observations
- 3) Radar, Lightning and Satellite
- 4) Weather warning of District/City-wise
- 5) Nowcasting (District/City-wise)
- 6) Issuing Bulletin daily basis

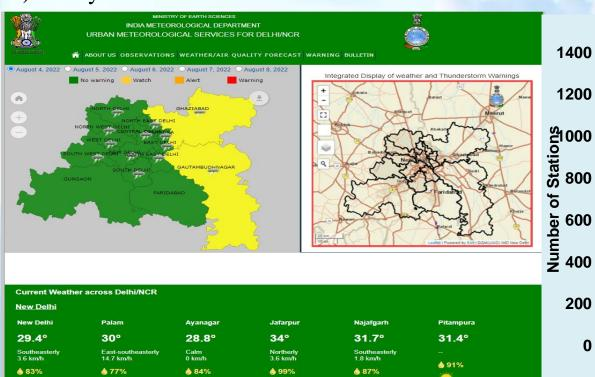


Urban Meteorological Services

Setting up High Density Meso-network and high resolution Modeling framework for major cities for Early Weather and Air pollution Monitoring/Forecast

- 1) Current Weather Observations
- 2) Current Air quality Observations
- 3) Radar, Lightning and Satellite data
- 4) Weather warning of District/stations
- 5) Nowcasting (District/stations)
- 6) Daily Bulletin

देशान के मा मा के वा हि।



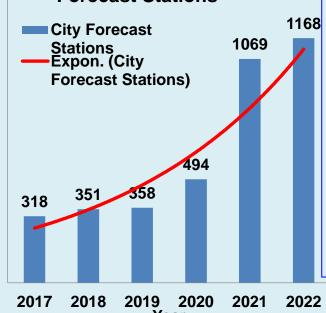
Augmentation:

Commissioning of 5X-Band DWRs and 200AWS/ARGs in major cities for development of Urban Meteorological Services

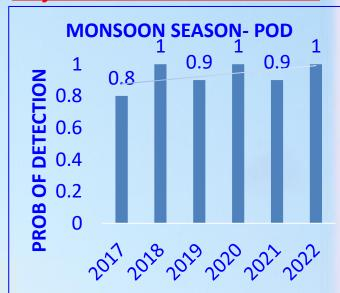
Future Plan:

More than 100 Smart Cities

Cumulative number of City Forecast Stations



City forecast skill over Delhi



MONSOON SEASON-FAR





has	taken	up	Imp	act	Bas	ed
sting	(IBF) i	n a	big	way	and	i-
pro	ovides	a	very	, ef	fect	ive
ork	for g	enei	cating	g IE	BF 1	for
mega	cities					
	sting provork	sting (IBF) i provides	sting (IBF) in a provides a ork for gene	sting (IBF) in a big provides a very vork for generating	sting (IBF) in a big way provides a very ef vork for generating IE	has taken up Impact Bassting (IBF) in a big way and provides a very effective for generating IBF to megacities

- □Strengthening of rainfall monitoring network in non representative pockets of Mumbai especially on eastern side and up western coast.
- Model consistency during the events

- ☐ Changing Rainfall Pattern
- □ Precise Mechanism of verification
- □ Receiving disaster data from state govt.
- □Interactive platform required for sharing the feedbacks even from the general public *(Crowd Sourcing)*

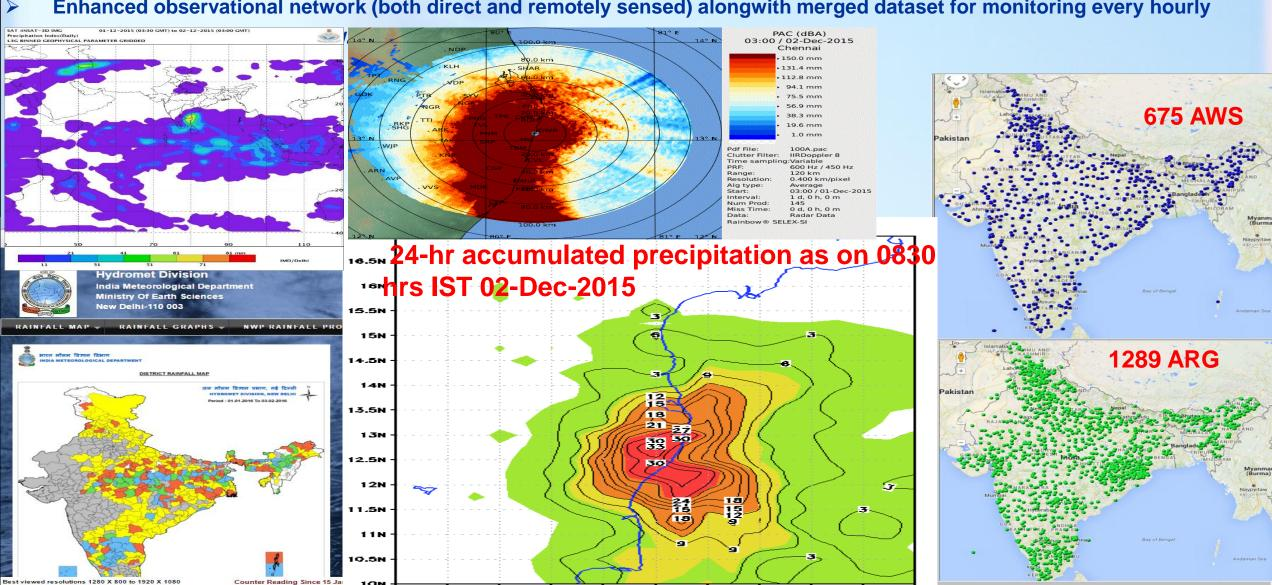




Existing Rainfall monitoring system and need

DWR Chennai – 24-hr rainfall, 02-12-2015/ 0830 hrs IST

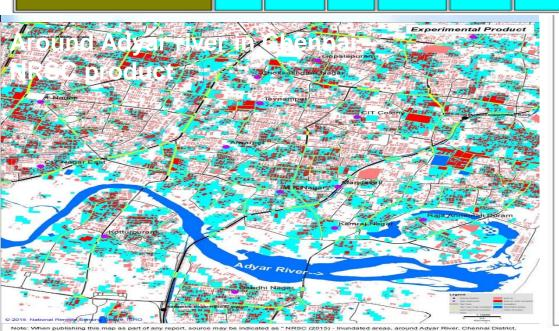
Enhanced observational network (both direct and remotely sensed) alongwith merged dataset for monitoring every hourly

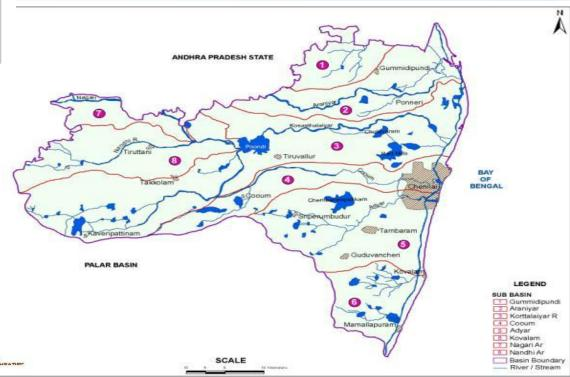


Issues:Real time MONITORING OF WATER BODIES

RESERVOIR	Full Tank Level (ft.)	Full Capacity (mcft)	Level (ft)	Storage (Mcft)	Inflow (cusecs)	Outflow (cusecs)	Rainfall (mm)	Storage as on same day last year (mcft)
POONDI	140.00	3231	138.75	2745.00	8329	8552	74.6	280.00
CHOLAVARAM	64.50	881	60.32	595.00	423	400	36.0	61.00
REDHILLS	50.20	3300	47.90	2790.00	1027	1050	27.0	1329.00
SUB TOTAL	-	7412	-	6,130.00	-	-	-	1,670.00
CHEMBARAMBAKKAM	85.40	3645	83.48	3141.00	960	900	17.0	1189.00
TOTAL	-	11057	-	9,271.00	-	-	-	2,859.00
ENTRY POINT	-	-	-	-	0	-	106.0	
KORATTUR ANICUT	-	-	-	-	-	-	5.0	
TAMARAIPAKKAM	-	-	-	-	-	-	69	-

- No operational mechanism exists for daily monitoring of all water bodies
- Local, DISTRICT and catchment level R/F FORECAST





Defining city specific drainage system and topography

- Information on drainage system including drainage capacity at different locations / areas in a city.
- Digital data on drainage system are needed
- Cartosat data at 30 m resolution freely available
- 2 metre data are needed for mega-cities
- Vertical resolution of 0.5 m needed.





Decision support system

- **≻Observation (Rainfall, water level)**
- **▶** Drainage system data
- **➤ Digital elevation model**
- **≻Prediction**
- **➤ Meteorological Models**
- >Hydrological and hydrodynamical Model
- **≻Vulnerability model**
- >Terrain model
- **≻**Coastal inundation model

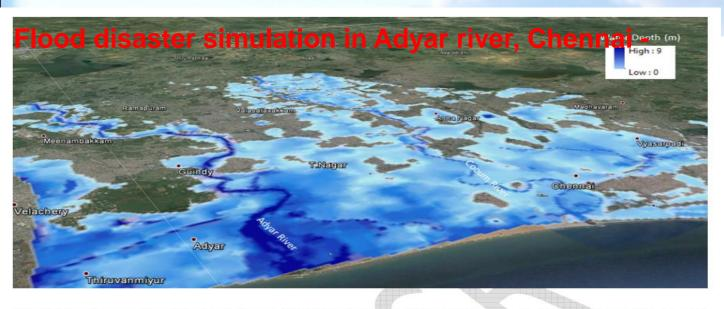



Fig.8 Flood inundation simulations (Northern part of Chennai , up to 20 km from the coast)



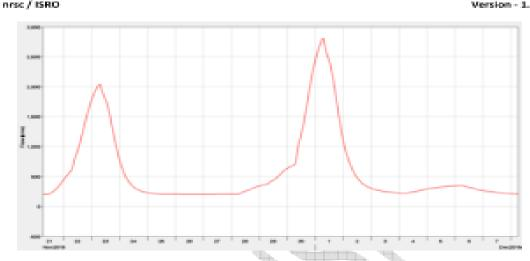


Fig. 6 Computed flood hydrograph of Adyar River

Thank you



